
## Price Tass Issue 108 August, 2009

## Cycling Nyc











The Manhattan waterfront was once a working port.



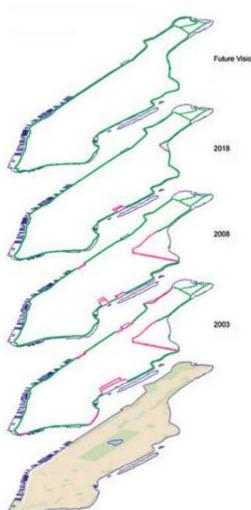








a complete connected Manhattan Greenway





More than 20 of the 32 miles of the Manhattan Waterfront Greenway are on the water or otherwise complete.

Twelve miles to go.





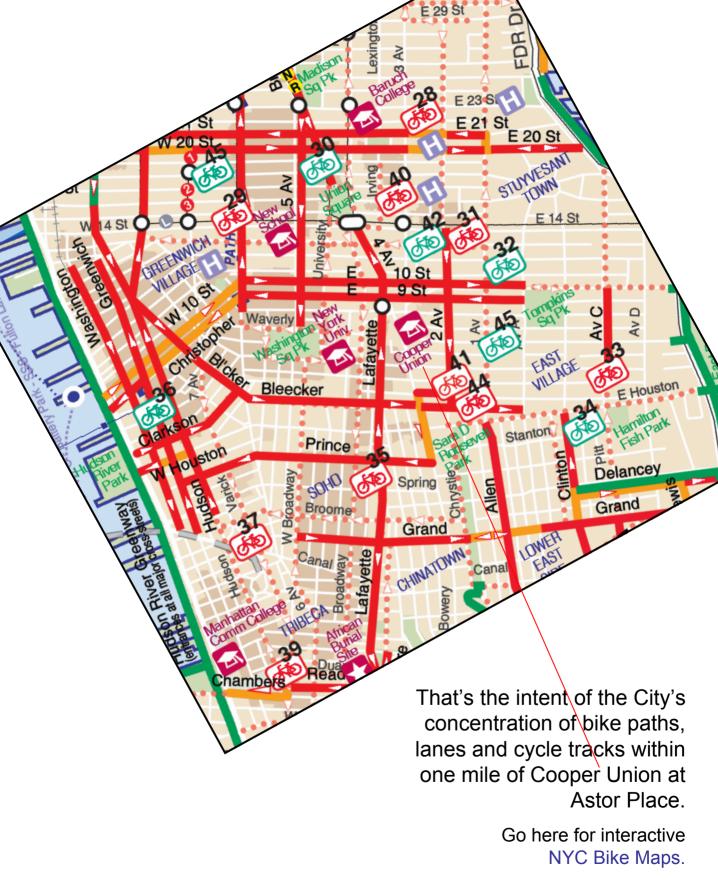
... as underway at the East River Park below the Williamsburg Bridge.

For the first time in Manhattan's history, the neighbourhoods between Midtown and Downtown Manhattan will have access to the waterfront for active transportation.

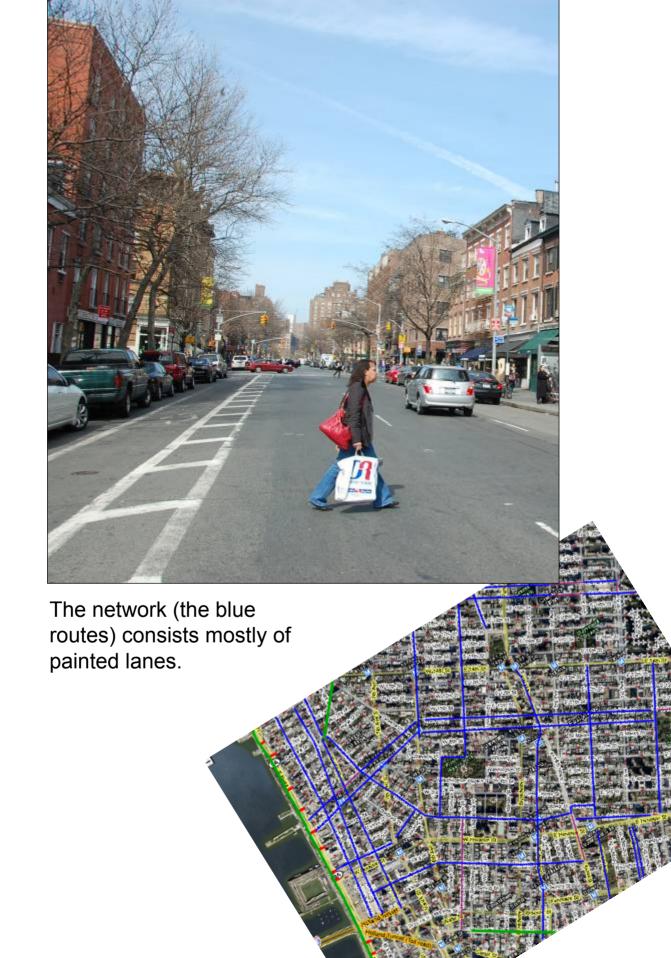
These neighbourhoods - the East and West Villages, Loisaida, SoHo, Tribeca, the Lower East Side, NYU and Cooper Union - all have a high percentage of students and residents inclined to adopt cycling.

The maximum distance across the island is about three miles on flat terrain – comfortable for cycling. Depending, that is, on whether there is a connected grid of safe routes.

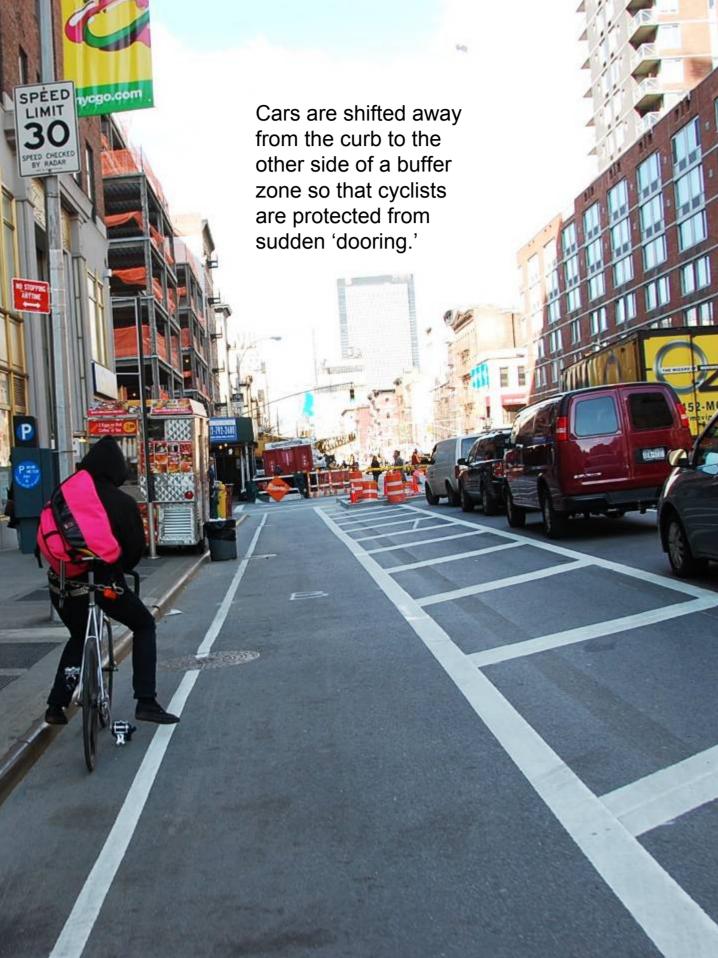




New York City's bike map is here.










Cyclists get the curb lane, away from the moving vehicular traffic.





Intersection movements are controlled by traffic signals, to accommodate cyclists going straight and drivers turning left.

Note the green signal for cyclists and the red stoplight for motorists. Each waits a turn.



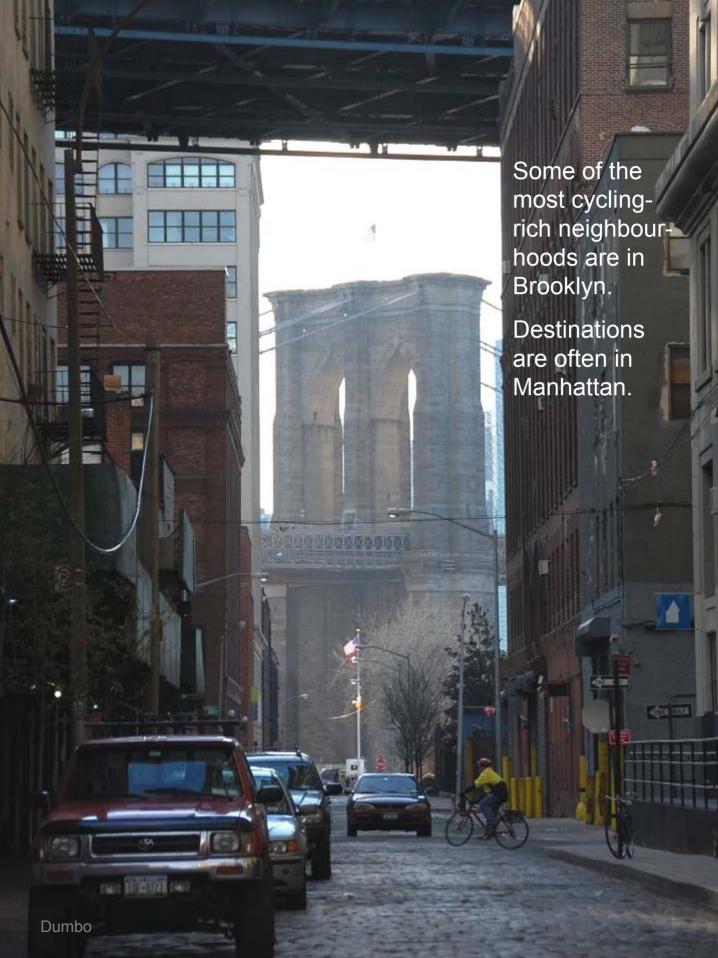


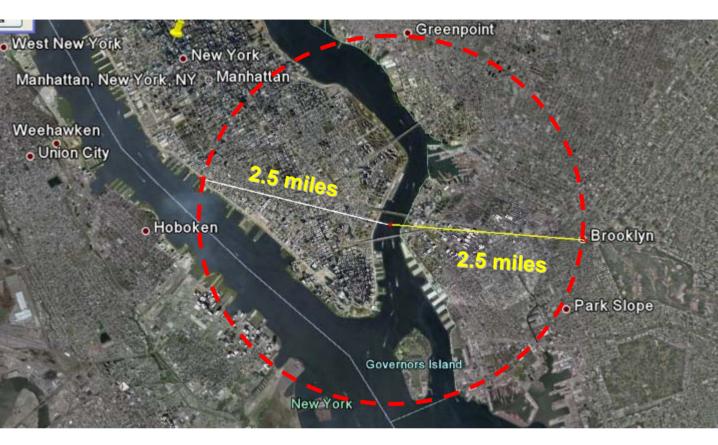
Problem: Bike salmon.

The cycle tracks are one-way. But bike salmon swim upstream against the flow.

But because they can't see the downstream signals, they don't know when the traffic will turn.







Within a diameter of five miles, a cyclist living in Park Slope, Brooklyn, can reach every destination in Manhattan south of 14<sup>th</sup> Street. And a bicycle, depending on the traffic and the subway connections, can be the fastest way to go.

Friday, Nay 15, 2009

Commuting with the Commissioner on NYC's Bike to Work Day as Eleabeth Press on May 15, 2009



More here on Streetfilms





has a ped/bike route above the traffic that is accessible, safe and spacious a real-life New York stage set for every one who walks, runs, bikes, blades, skates or strolls.

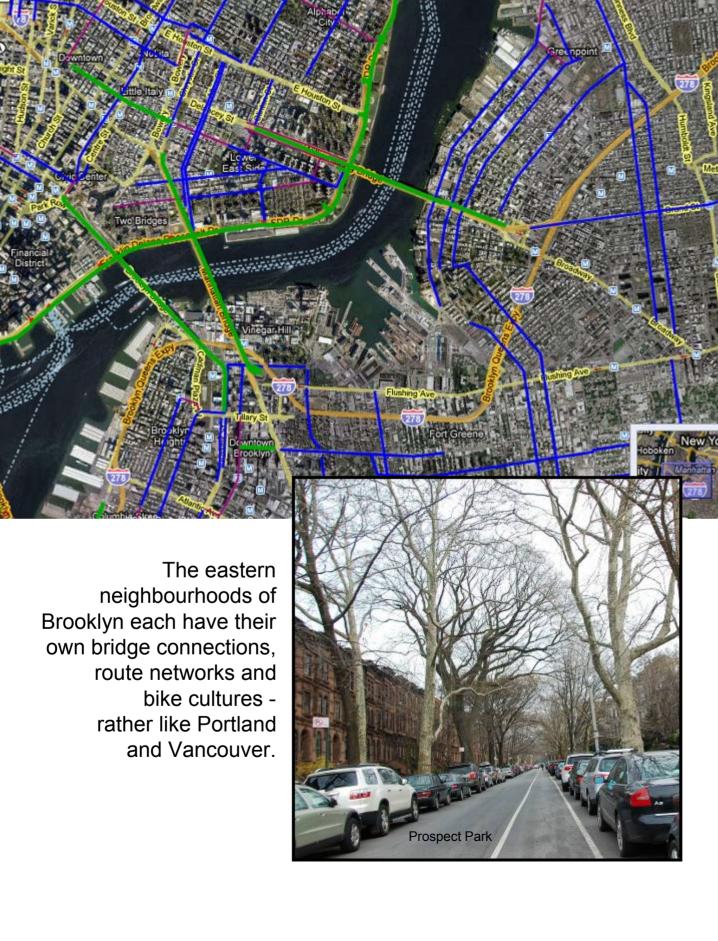
> No experience of New York is complete without crossing an East River bridge.

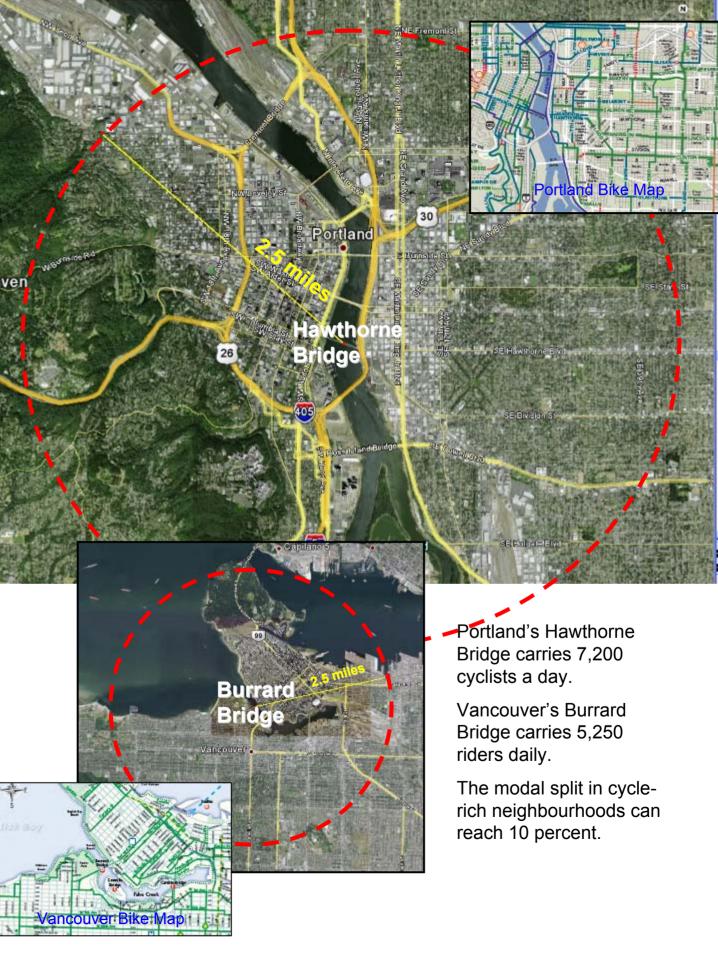


In July 2008, 2,257 bike riders used the Williamsburg Bridge every day. The Brooklyn and Manhattan Bridges had 2,939 riders combined.


Overall, the Manhattan Central Business District got 12,500 commuter cyclists daily in 2008 - up 35 percent.









From fixies to fashion, bike culture is becoming synonymous with New York style.



Eimes





Video



David Byrne's bike racks

BICYCLE



Biking Rules from Transportation Alternatives





Transportation Alternatives, NYC advocates for cycling, walking and public transit, sums it up:

In the last two years:

- · Bike parking in indoor garages
- The installation of thousands of bike racks
- The Hudson River Greenway
- Bicycle paths on all of the East River bridges
- · A doubling of the bike network since 2006 to 200 lanes
- Physically separated bike lanes
- · A new street code for city cyclists

Its leaders on are onside.



From *The New Yorker* August 24, 2009


Taking on the Mayor

As the economy recovered, (Mayor Michael) Bloomberg set about trying to transform the city, on a scale not seen since the days of Robert Moses.

"You know, Moses did some things that turned out not to be great: cutting us off from the waterfront, putting roads all along the water."

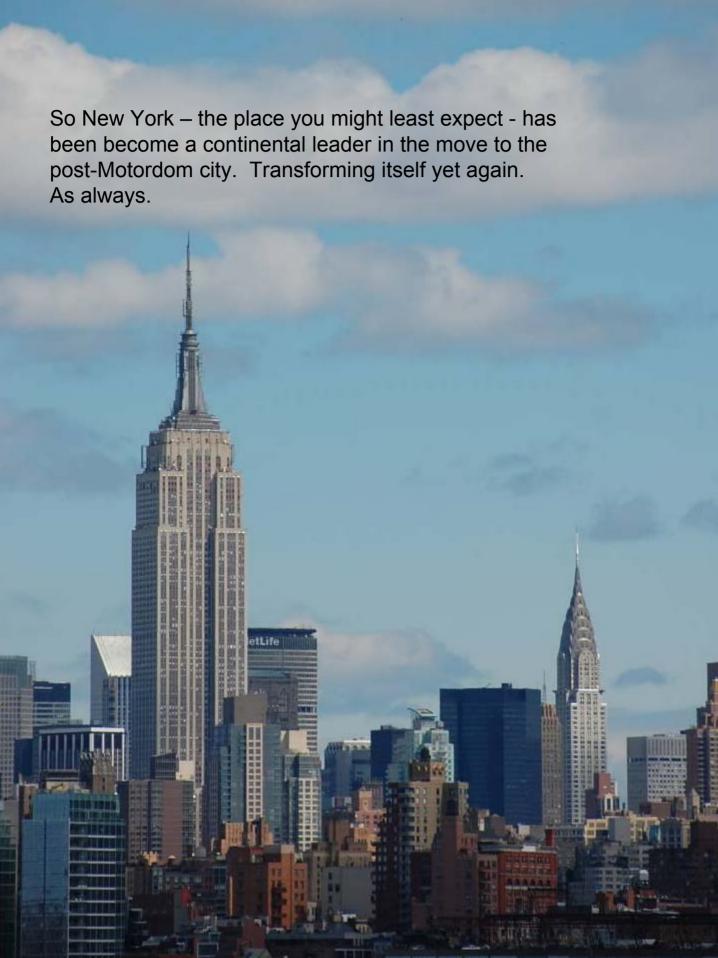
The Bloomberg model ... was based to a large extent on undoing the Moses legacy.






In the ongoing tension between the visions of Robert Moses and Jane Jacobs, New York, which tried so hard to accommodate itself to Motordom, is now leading the world in Sustainable Streets.

Jane, it seems, is winning.





Web: **pricetags.ca** 

Index: Issue 100

Blog: pricetags.wordpress.com
Click here for past issues

