



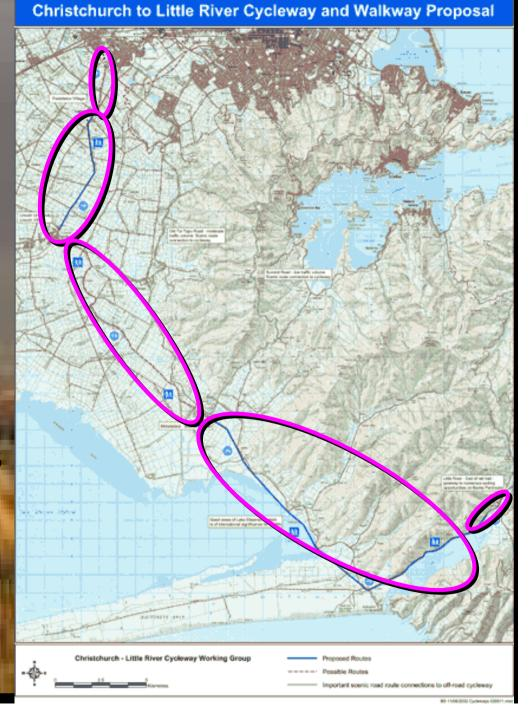




- An off-road, high quality cycle way / walk way
- From Hornby to Little River
- 44km in length (26km in operation)
- Recreational & Commuter function
- An intergenerational community asset

## ROUTE

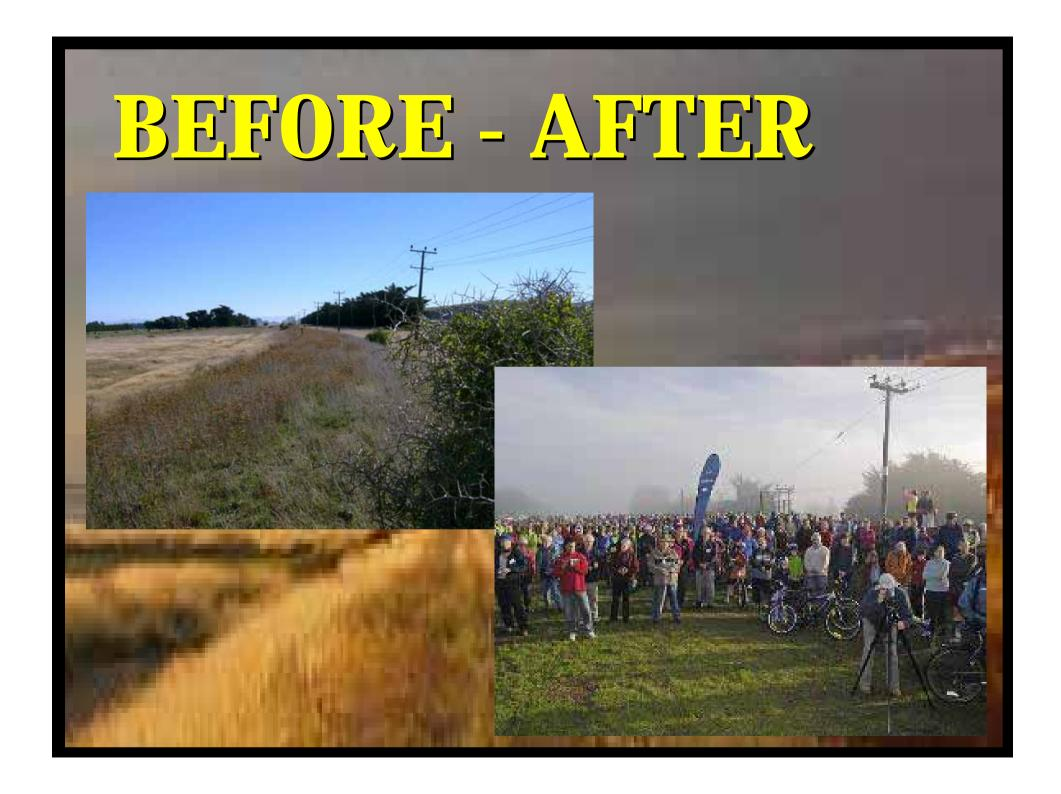
- Hornby Prebbleton
- Prebbleton Lincoln
- Lincoln Motukarara
- Motukarara Catons Bay
- Catons Bay Little River

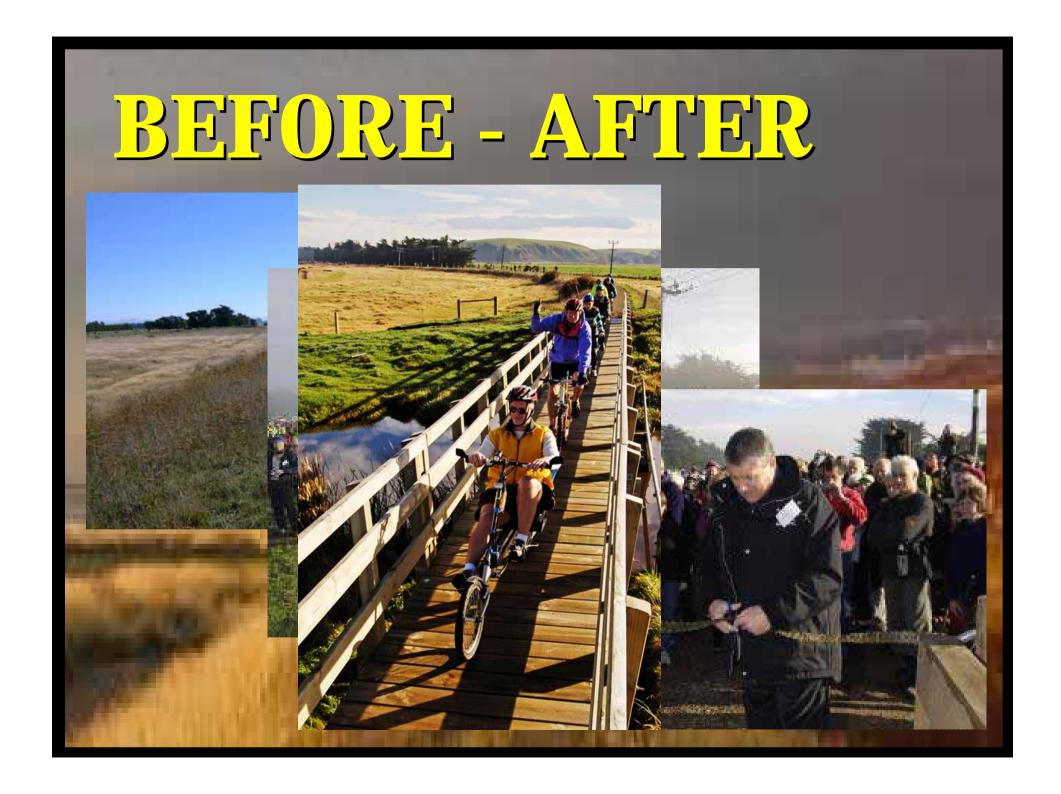




- Motukarara Catons Bay
  - 20km track
  - bridges
  - fencing
  - cattle stops
  - toilets
  - station
  - plantings


**Opened May 2006** 





## BEFORE - AFTER





## PROGRESS

■ Prebbleton – Lincoln

**Opened Nov 2006** 

- 7km sealed
- scene of 2006 Mayoral Challenge





■ Prebbleton – Lincoln

**Opened Nov 2006** 

- 7km sealed

scene of 2006 Mayoral Challenge





# ABIGTHANK YOU Over \$1,700,000 Raised

### **PLATINUM:**

- Sustainable Management Fund
- Eureka Gaming Machine Trust
- Canterbury Community Trust
- Ministry of Tourism

# A BIG THANK YOU Over \$1,700,000 Raised

#### GOLD:

- Scottwood Gaming Machine Trust
- Caversham Gaming Trust
- Pub Charity
- NZ Lottery Grants Board
- The Southern Trust

#### **BRONZE:**

- Lion Gaming
- Rotary Club of Hornby Charitable Trust
- The Canterbury Foundation
- NZ Community Trust

## A BIG THANK YOU

### **Project Supporters:**

- Environment Canterbury
- Department of Conservation |
- Selwyn District Council
- Christchurch City Council
- Wairewa Runanga
- Takuahi Research & Development Company Ltd
- Rapaki Runanga
- Te Waihora Board
- Te Runanga o Ngai Tahu
- Rotary Club of Lincoln

- Rotary Club of Hornby
- Waihora Ellesmere Trust
- Lincoln Community Committee
- Prebbleton Community Assn
- Riccarton-WigramCommunity Board
- Transit New Zealand
- Land Transport New Zealand
- Federated Farmers

